

GENERAL NOTES

- 1. ELEVATIONS SHOWN ARE IN US FEET, NORTH AMERICAN VERTICAL DATUM OF 1988.
- 2. STATIONS SHOWN ON DRAWINGS ARE ALONG CENTERLINE OF STRUCTURE.
- 3. NUMBERS IN 🚫 INDICATE QUOTE ITEMS UNDER WHICH PAYMENT WILL BE MADE.
- LETTERS AND NUMBERS IN \bigcirc INDICATE THE DETAIL CALL-OUT AND SHEET ON WHICH REFERENCE DETAIL IS SHOWN. 4
- 5. NUMBERS IN A REFER TO NOTES ON THE SAME SHEET UNLESS OTHERWISE NOTED.
- TOPOGRAPHY AND CROSS SECTIONS FOR THIS PROJECT WERE TAKEN FROM SURVEYS PERFORMED IN 6. 11/2014.
- SOIL TEST BORINGS FOR THE PROJECT WERE MADE IN MAY 2014, AND THEIR LOCATION IS MARKED BY THE SYMBOL . SUBSURFACE SOIL INVESTIGATION RESULTS ARE FURNISHED FOR INFORMATION ONLY, IN ACCORDANCE WITH SUBSECTION 2-7 OF THE STANDARD SPECIFICATIONS, AND NO WARRANTY IS MADE 7. THEREFOR.
- EXISTING IMPROVEMENTS WITHIN THE RIGHT OF WAY AND WORK AREAS SHALL REMAIN AND SHALL BE PROTECTED UNLESS OTHERWISE NOTED. DAMAGED IMPROVEMENTS SHALL BE REPLACED IN KIND TO A CONDITION EQUAL TO OR BETTER THAN THAT WHICH EXISTED PRIOR TO CONSTRUCTION.
- UTILITIES ARE SHOWN AS KNOWN TO EXIST AT TIME OF SURVEY. UTILITIES MAY HAVE BEEN OMITTED, MISPLACED, AND/OR RELOCATED. CONTRACTOR SHALL EXERCISE CARE IN EXCAVATION AND SHALL PROTECT ALL UTILITIES.
- SYMBOL A INDICATES THE LOCATION OF THE HORIZONTAL AND VERTICAL CONTROL POINTS WHICH WILL 10. BE FURNISHED BY THE AGENCY FOR THE CONTRACTOR'S USE.

COUNTY OF VENTURA BENCH MARK 111-4 (1986) ELEV.=105.517 VENTURA COUNTY BRASS DISK 0.5 MILE NORTHERLY ALONG ROSE AVENUE FROM ITS INTERSECTION WITH ORANGE DRIVE, 97.0 FEET WESTERLY FROM THE CENTER OF ROSE AVENUE AT THE ENTRANCE TO THE UNITED WATER CONSERVATION DISTRICT YARD, IN THE CONCRETE FOUNDATION OF A CHAIN LINK FENCE.

		<u>S</u>	URVEY CON	TROL POINT	<u>S</u>
POINT	#	NORTHING	EASTING	ELEVATION	DESCRIPTION
38		20923.223	19842.705	93.819	MAG NAIL & WASHER
46		20700.304	19672.402	93.445	SCRBX@HELSAM AVE
43		20945.117	19887.026	93.950	LT&T VENT.CO.

11. SEWER ELEVATIONS AND GAS LINE LOCATIONS ARE FROM COUNTY RECORD DRAWINGS DATED 3/10.

CONTRACTOR SHALL NOTIFY UTILITY OWNERS A MINIMUM OF 48 HOURS PRIOR TO STARTING WORK IN 12. AREAS AFFECTING THEIR FACILITIES:

THE RIO PLAZA WATER COMPANY	TEL. NO. (805) 525-4200 FRANK BROMMENSCHENK	ENKEL
MUTUAL WATER COMPANY OF VINEYARD AVE ESTATES	TEL. NO. (805) 485–8449 JIM BURKE	
SOUTHERN CALIFORNIA EDISON CO.	TEL. NO. (714) 796-9932 KIM GURULE	
SOUTHERN CALIFORNIA GAS CO.	TEL. NO. (818) 701–4516 P.J. MARTIN	
COUNTY OF VENTURA WATER & SANITATION DISTRICT (SEWER ONLY)	TEL. NO. (805) 378–3000	
TIME WARNER CABLE	TEL. NO. (818) 700-5910 LISA POWERS	

UNDERGROUND SERVICE ALERT

1-800-422-4133 CALL USA/SC

FOR UNDERGROUND LOCATION

2 WORKING DAYS BEFORE YOU DIG

REPLACE BALBOA BUS STOP/DESIGN/DESIGNDRAWINGS/90 PERCENT PLANS/

APP.

DATE

VE DATE 9/28/16 KIRBY D

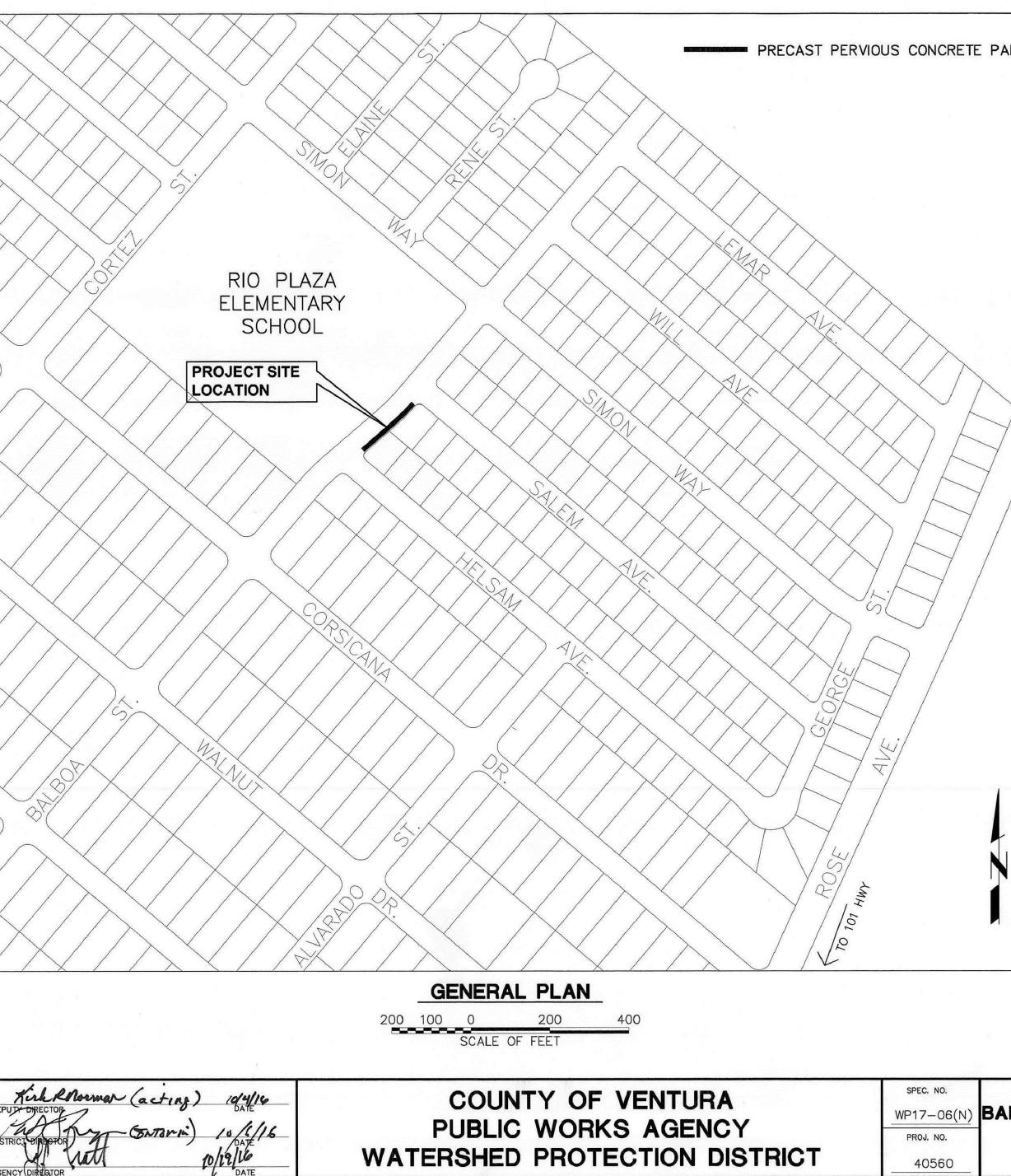
REVISION DESCRIPTION

COUNTY OF VENTURA PUBLIC WORKS AGENCY

VENTURA COUNTY WATERSHED PROTECTION DISTRICT


ZONE #2

BALBOA STREET PERVIOUS BUS STOP REPLACEMENT



	a and the set of a structure of		CALIFORNIA CONTRACTOR		a an	A COMPANY OF THE OWNER, NAME OF THE	
						e v s	
					SHEETS	8	
				NO. TITLE			
Т		2	1. 2.		RAL PLAN & DETAIL		
I							
т							
5 	7						
ANELS							
/					×.		
1 /							
1							
		RECOR	DRAWING		11	SED PROFESSIONAL	
	1	1	12/0	7/2016	1/25	1 10	1161

DATE PROJECT COMPLETED <u>12/9/2016</u> REVISIONS SUBMITTED BY N/A DRAWING REVISED BY N/AAPPROVED BY <u>D. KIRBY</u> DATE <u>1/13/17</u>



SHEET 1


of _____2

DRAWING NO.

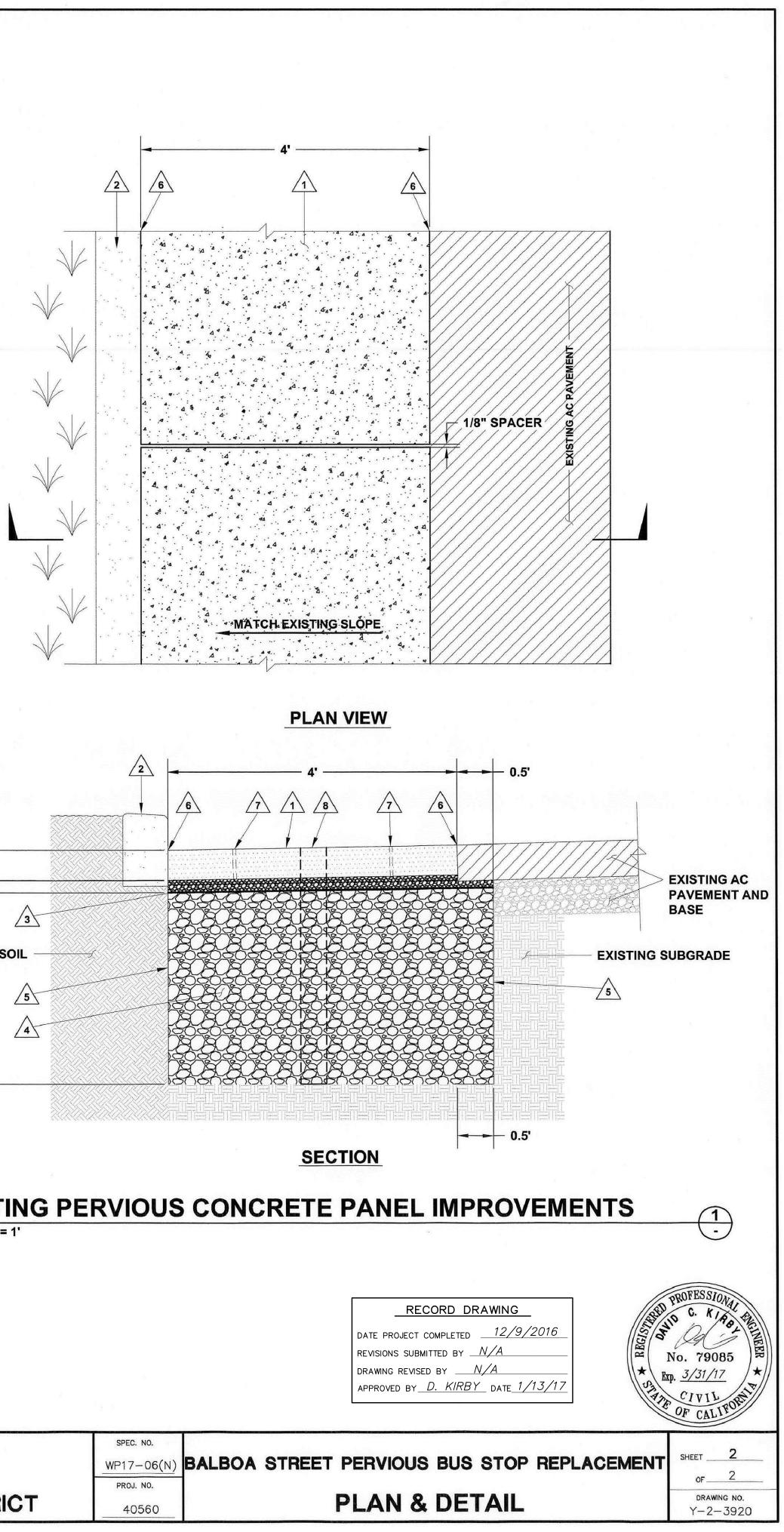
Y-2-3919

BALBOA STREET PERVIOUS BUS STOP REPLACEMENT

GENERAL PLAN







Ad.	10/4/16	COLIN
PROJECT MANAGER	DATE	COUN
Kich Roman	10/4/16	PUBLIC
DEPUTY DIRECTOR	10/6/16	WATERSHED
DISTRICT DIRECTOR	DATE	a a cara a cara a cara a cara a cara a cara da cara a

COUN.	TY OF V	ENTU	RA
PUBLIC	WORKS	AGE	NCY
VATERSHED	PROTEC	TION	DISTRICT